

PROJECT MANAGEMENT

REPORT TO COUNCILLORS #3





GRANT PROGRAM SUMMARY

The Project Management Team are currently responsible for works to the value of \$54.6 million.

Stronger Community Fund (SCF) - \$14.2 million

- Infrastructure Projects & Strategic Planning Projects

- Round 1 \$9 million + \$1 million (46 local organisations shared this \$1 million)
- Round 2 \$4.2 million

New Council Implementation Fund (NCIF) – \$6.9 million

- Organisational Development Projects

- Round 1 \$5 million
- Round 2 \$1.9 million

MERGER FUNDING FROM NSW STATE GOVERNMENT OFFICE OF LOCAL GOVERNMENT (OLG)

Stronger Country Community Fund (SCCF) \$6.7 million

- Infrastructure & Strategic Planning Projects

- Round 1 \$2.9 million
- Round 2 \$2.3 million
- Round 3 \$1.5 million •

FUNDED BY NSW STATE GOVERNMENT DEPARTMENT PREMIER AND CABINET (DPC)



GRANT PROGRAM SUMMARY - Continued

Gundagai Sewerage Treatment Plant \$13.5 million

FUNDED FROM NATIONAL STRONGER REGIONS FUND \$3.5 MILLION & NSW STATE GOVERNMENT SEWER \$10 MILLION

Council Capital Works Program \$8.6 million

FUNDED FROM COUNCIL RESERVES.

Waste Facilities Upgrade \$1.4 million \$1 million for Cootamundra, \$400k for Gundagai

FUNDED BY COUNCIL WASTE RESERVES.

Miscellaneous Projects \$1 million

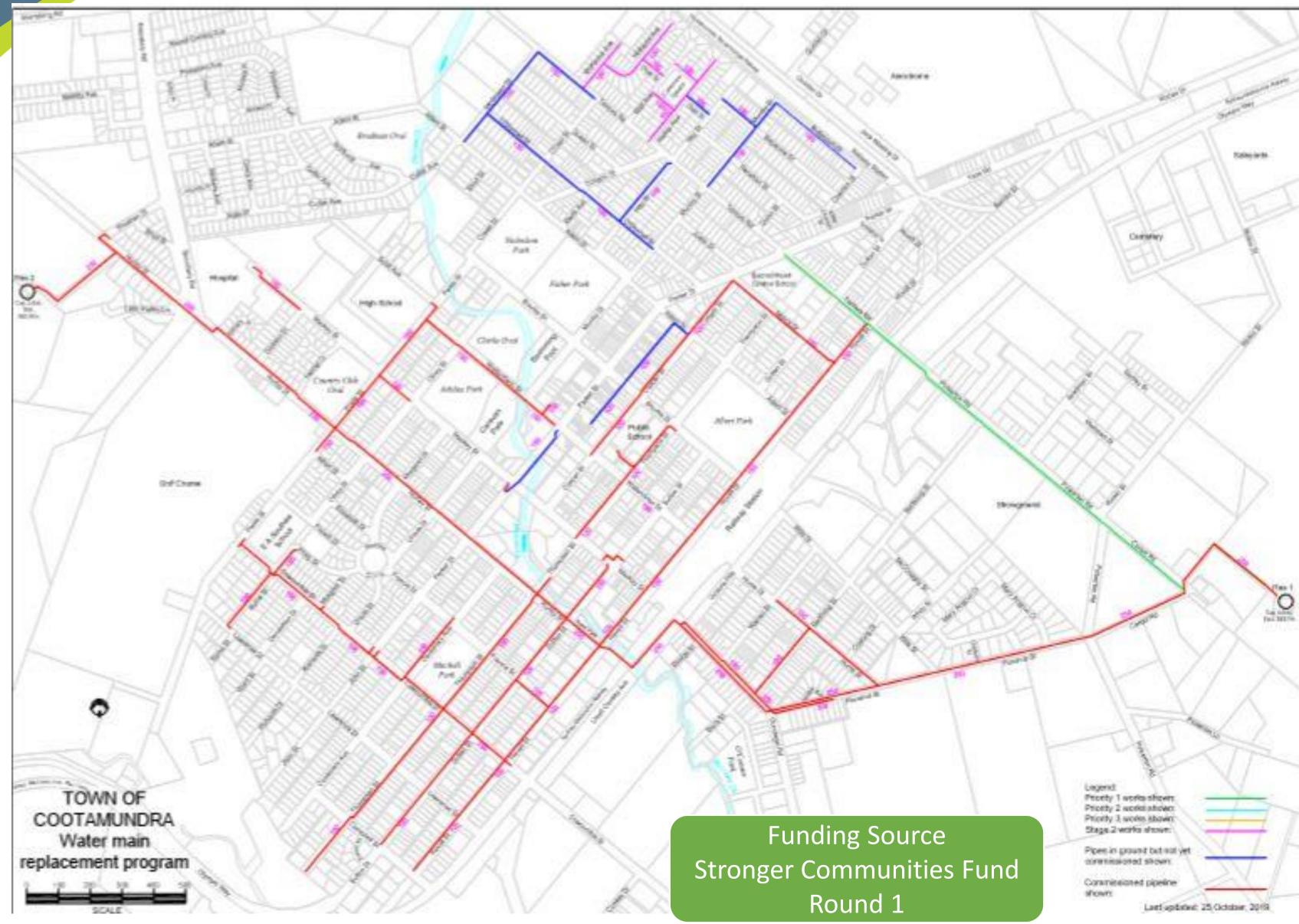
FUNDED FROM VARIOUS NSW STATE GOVERNMENT DEPARTMENTS. I.e NSW FISHERIES, COUNCIL TRUCK WASHES, NRL GRANTS.

Flood Damage Projects \$2.3 Million

FUNDED FROM RMS



Water Main Replacement Project







CGRC








Gundagai Pool Tiling & Disabled Ramp








Gundagai Pool Tiling & Disabled Ramp



Funding Source Stronger Communities Fund Round 1



Cootamundra AFL Clubrooms Project





Gundagai Racecourse & Showground Amenities Block

will

E DISABLED

15



Cootamundra Tourism Website

VISIT COOTAMUNDRA

ACCOMMODATION THINGS TO SEE & DO EATING OUT WHATS ON GETTING HERE ABOUT CONTACT

FOLLOW THE **GOLDEN FLOW OFWATTLE**

0 🗹

The name Cootamundra was likely derived from the Wiradiuri word guudhamang for "turtle", as the town is around a low-lying marshland, which is ideal turtle habitat.

Cootamundra was incorporated as a township on 9 August 1861, and the first white settlers bought their lots in early 1862.

Funding Source CGRC



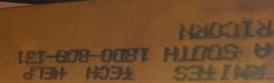


Like many other towns in the Riverina, it was originally populated by those attracted by the gold rush of the 1860s (with mining taking place at the nearby Muttama Reef mine from 1862) but became a quiet yet prosper agricultural community after the local deposits were exhausted. There are many large and impressive buildings in the town centre which hail back to these prosperous times.

Muttama Hall











Jubilee Park








Jubilee Park








Carberry Park



Max Whitteron Memorial Garden




Funding Source CGRC





Gundagai Netball Courts Light Project

Stronger **Communities Fund** Round 1



Gundagai Stan Crowe Oval Light Project



Cootamundra Footpath Renewal Project







Southside Supporters Amenities Block Project



Installation of drainage in Thompson Street Laneway

Funding Source

CGRC







Installation of drainage in Thompson Street Laneway

Funding Source

CGRC





Gundagai Tigers Gymnasium Project



Gundagai Tigers Gymnasium Project




Cootamundra Streetscape Beautification





Funding Source CGRC

Owen Vincent Oval Carpark Project





Funding Source CGRC



Cootamundra Swimming Pool Waterpark Project



Gundagai Bowls, Tennis & Golf Club Multipurpose Storage Facility





Gundagai Bowls, Tennis & Golf Club Multipurpose Storage Facility



Round 2

Cootamundra Community Garden







Sheridan and West Street Intersection



Cemetery Improvement Projects



New Lawn Beams and seats installed at Gundagai, South Gundagai, Tumblong and Coolac Cemeteries.









Gundagai Stormwater Mitigation Project









COOTAMUNDRA -GUNDAGAI REGIONAL COUNCIL